

CANPO BOLD area of Asmara



Formerly Eritrean National Assembly

Fish market place in ASNARA




Swedish Evangelical Mission Highschool in ASMARA




International airport of ASMARA





CONBISHTATO Avenue in the center of Asmora



ASMARA by night



Asmara street scene



Asmara: St. Mary's cathedral



Institute SANTA FAMILIA



Petroleum refinery in ASSAB



Hospital in ASSAB




Gurgusum: A popular s swiming resort outside Massaua.



Port facility at the Massaua harbor




Massaua from the air




partial view of Asmara. A cathedral and a mosque in the background



Assara: the capital city of Eritrea in photographs








A street in Asab



Partial view of ASSAB port



Sunset in ASSAB





Orange plantation in the western lowland



Caucus tree: a summer fruit



Coconat tree



Baobab



Euphorbia



Lilly wild flower



Elaberet farm estate
















Salty soil and salty mountain tops in the Danakil shores of the Red Sea









A bus crossing overflooded river near Himberty




Danakil shores of the southern flank of Eritrea



Rocky mountain hills near Senafe





Open air mass at St: Mary's church in Asmara



Coptic orthodox festivities



Celebration of Meskel: the finding of the true cross in Adi Ugri

0.00






Celebration of Neskel: the finding of the true cross in Add Ugri













coffee





maiz






















the church's women's group



Ordination of priests



Confirmation



baptism of child



church service with a guest speaker and translator



Church service



